DOI: 10.1111/2041-210X.13695

PERSPECTIVE

A laboratory for conceiving Essential Biodiversity Variables (EBVs)—The 'Data pool initiative for the Bohemian Forest Ecosystem'

Hooman Latifi ^{1,2} 💿 Stefanie Holzwarth ³ Andrew Skidmore ^{4,5} 💿 Josef Brůna ⁶ 💿
Jaroslav Červenka ⁷ Roshanak Darvishzadeh ⁴ 💿 Martin Hais ⁸ 💿 Uta Heiden ⁹ 回
Lucie Homolová 10 \bigcirc Peter Krzystek 11 \bigcirc Thomas Schneider 12 Martin Starý 7
Tiejun Wang ⁴ 💿 Jörg Müller ^{13,14} 💿 🕴 Marco Heurich ^{13,15,16} 💿

¹Department of Photogrammetry and Remote Sensing, Faculty of Geodesy and Geomatics Engineering, K. N. Toosi University of Technology, Tehran, Iran; ²Department of Remote Sensing, University of Würzburg, Würzburg, Germany; ³Earth Observation Center (EOC), German Aerospace Center (DLR), Wessling, Germany; ⁴Faculty of Geo-Information Science and Earth Observation (ITC), University of Twente, Enschede, The Netherlands; ⁵Department of Environmental Science, Macquarie University, Sydney, NSW, Australia; ⁶Institute of Botany of the Czech Academy of Sciences, Průhonice, Czech Republic; ⁷Šumava National Park, Vimperk, Czech Republic; ⁸Department of Ecosystem Biology, Faculty of Science, University of South Bohemia, České Budějovice, Czech Republic; ⁹The Remote Sensing Technology Institute (IMF), German Aerospace Center (DLR), Wessling, Germany; ¹⁰Global Change Research Institute of the Czech Academy of Sciences, Brno, Czech Republic; ¹¹Faculty of Geoinformatics, Munich University of Applied Sciences, Munich, Germany; ¹²Institute of Forest Management, TUM School of Life Sciences Weihenstephan, Technische Universität München, Freising, Germany; ¹³Bavarian Forest National Park, Grafenau, Germany; ¹⁴Field Station Fabrikschleichach, Department of Animal Ecology and Tropical Biology, Biocenter, University of Würzburg, Rauhenebrach, Germany; ¹⁵Chair of Wildlife Ecology and Wildlife Management, University of Freiburg, Freiburg, Germany and ¹⁶Faculty of Applied Ecology, Agricultural Sciences and Biotechnology, Institute for Forest and Wildlife Management, Koppang, Norway

Correspondence

Hooman Latifi Email: hooman.latifi@kntu.ac.ir

Funding information

Akademie Věd České Republiky, Grant/ Award Number: 67985939; Horizon 2020 Framework Programme, Grant/Award Number: 834709 and H2020-EU.1.1

Handling Editor: Aaron Ellison

Abstract

- 1. Effects of climate change-induced events on forest ecosystem dynamics of composition, function and structure call for increased long-term, interdisciplinary and integrated research on biodiversity indicators, in particular within strictly protected areas with extensive non-intervention zones. The long-established concept of forest supersites generally relies on long-term funds from national agencies and goes beyond the logistic and financial capabilities of state- or region-wide protected area administrations, universities and research institutes.
- 2. We introduce the concept of data pools as a smaller-scale, user-driven and reasonable alternative to co-develop remote sensing and forest ecosystem science to validated products, biodiversity indicators and management plans. We demonstrate this concept with the Bohemian Forest Ecosystem Data Pool, which has been established as an interdisciplinary, international data pool within the strictly protected Bavarian Forest and Šumava National Parks and currently comprises 10 active partners. We demonstrate how the structure and impact of the data pool differs from comparable cases.
- 3. We assessed the international influence and visibility of the data pool with the help of a systematic literature search and a brief analysis of the results. Results

This is an open access article under the terms of the Creative Commons Attribution-NonCommercial License, which permits use, distribution and reproduction in any medium, provided the original work is properly cited and is not used for commercial purposes. © 2021 The Authors. *Methods in Ecology and Evolution* published by John Wiley & Sons Ltd on behalf of British Ecological Society primarily suggest an increase in the impact and visibility of published material during the life span of the data pool, with highest visibilities achieved by research conducted on leaf traits, vegetation phenology and 3D-based forest inventory.

4. We conclude that the data pool results in an efficient contribution to the concept of global biodiversity observatory by evolving towards a training platform, functioning as a pool of data and algorithms, directly communicating with management for implementation and providing test fields for feasibility studies on earth observation missions.

KEYWORDS

bohemian forest ecosystem, data pool, forest ecosystem science, remote sensing, remote sensing-enabled essential biodiversity variables

1 | INTRODUCTION

1.1 | Background

Reporting on the status of biodiversity calls for increased and intensified forest ecological research, inter-alia by integrating multi-source data over space and time at finer spatial resolution. The indispensable and mostly aggregate measures known as Essential Biodiversity Variables (EBVs; Pereira et al., 2013) are suggested as a result of implementation of intergovernmental science-policy platforms like the Group on Earth Observations Biodiversity Observation Network (GEO BON, http://geobon.org) and are conceptualized to support climate change assessment and enable attentive and integrated biodiversity monitoring (Jetz et al., 2019). These variables were initially stirred by the Essential Climate Variables (ECVs, https://public.wmo. int/en/programmes/global-climate-observing-system/essentialclimate-variables), were selected among a larger number of variables in terms of scalability, temporal sensitivity, feasibility and relevance, and define essential measurements to capture biodiversity change, while being complementary to one another. In particular, the EBVs are well compatible with common space-borne remote sensing estimations of biodiversity due to their feasibility for being spatially continuous, thereby enabling upscaling from local sampling to larger spatial domains (Pereira et al., 2013).

On the one hand, many biodiversity indicators (including the EBVs) are commonly relevant to be investigated on large-scale domains encompassing multiple ecosystem types (Dyer et al., 2017). On the other hand, only approximately 2% of the entire vascular plant species have been estimated to have any trait measurements at a regional level (Jetz et al., 2016). In this context, remote sensing data and methods offer new avenues for biodiversity monitoring across different spatiotemporal domains. For example, the remote sensing-enabled EBVs (RS-EBVs; Pereira et al., 2013; Skidmore et al., 2015) have been suggested for harmonizing remote sensing support for quantification of biodiversity traits, and have been stated to substantially support monitoring ecosystem function, structure, community composition and species traits (Vihervaara et al., 2017). In-situ data are additionally required not only for collecting information on quantity, quality and dynamics of vegetation traits, but also for calibrating, validating and simulating those traits using physically based remote sensing approaches. Quantification and monitoring ecosystem function at a local level, as well as linkages to global ecosystem functions, will become a reality with the launch of global imaging spectroscopy systems, as proposed by European Space Agency (ESA, https://www.esa.int/) and National Aeronautics and Space Administration (NASA, https://www.nasa. gov/; Ustin & Middleton., 2021). Nevertheless, enough representative test sites with a high level of ecological complexity are needed as focus regions for in-situ data sampling efforts to explore new remote sensing sensors and technologies and evaluate their usefulness for practical measurement of species traits and ecosystem functions (Skidmore et al., 2015).

1.2 | Supersites, long-term ecological research (LTER) sites and data pools: A conceptual differentiation

The diverse and partially geographical- and financially dependent trends of forest ecosystem research entail free/open sharing policies for in-situ and remote sensing data sources. One way to achieve this is through the establishment of supersites or data pools that enforce integrated data collection and multidisciplinary, synergetic research and practice. A supersite has been defined as a comprehensively equipped research area including multiple ecosystem categories and fluxes, thus conducting extensive experiments to collect information on many mechanistic processes is enabled, which leads to better understanding the ecosystem properties. If supersites are networked on national level, then international networks like long-term ecological research (LTER), European long-term ecosystem research (eLTER) and international long-term ecological research (iLTER) can also be formed with the aim to minimize replications while providing platforms for joint research, information exchange and application for research funds (Mikkelsen et al., 2013) (Appendix 1).

Supersites have a long tradition in ecosystem observatory and management, with the main aim to provide statistically, geographically and climatically representative data that could be eventually applied as model-ready inputs for retrievals of both ecosystem status and dynamics (Karan et al., 2016). In summary, supersites commonly require (a) active, long-term data acquisition operations, supported by (b) appropriate funding and infrastructural capacity and (c) following well-established data acquisition, sharing and archiving protocols (see Fischer et al. (2011) and Karan et al. (2016) for recommendations on supersite selection and management).

These result in long-term investments in acquiring and archiving remote sensing data, combined with field measurements on fixed field stations (e.g. Flux Towers) and periodic measurements of biophysical attributes on representative locations (e.g. permanent sample plots). Examples of well-established forest supersites include Petawawa Research Forest (PRF, https://www.nrcan.gc.ca/scien ce-and-data/research-centres-and-labs/forestry-research-centres/ national-research-forests/13171) in Canada (White et al., 2019), Warra Tall Eucalypt supersite in Australia established within the terrestrial ecosystem research network (TERN) (https://supersites. tern.org.au/), as well as the LTER system (https://lternet.edu/ and https://www.lter-europe.net). Whereas the main features of the three site types are summarized in Figure 1, other well-known and comparable constructions and management arrangements are summarized in Appendix 1.

Successful and sustainable development of such constructions involve defining consistent guidelines, continuous funding as well as various data sharing policies that vary from supersite to supersite. While most supersites necessitate massive investments from national funding agencies coupled with a high administrative burden, smaller-scale data pools are less complex thanks to straightforward local management, less funding requirements and flexibility for augmented multi-sector and multidisciplinary research.

Data pools are also not restricted to certain measurements/instrumentations; thus they enable the provision of a greater variety of data. They commonly include open and catalogued metadata, without the need for the data to be necessarily open. The data pool is a mechanism to share data and information based on a contribution from partners, which differs with the US- and EU-based concepts of fully open global data.

Furthermore, data pools have a flexible structure to operate around specific thematic or disciple objectives, for example for validation of RS-EBVs (see Morsdorf et al., 2020 for recent example of Laegeren in Switzerland with thematic focus on joint use of radiative transfer models and LiDAR-derived forest structure for upscaling leaf-level RS-EBVs to canopy level). In the same manner, data pools may be thematically and/or geographically clustered based on

	Supersite	LTER, eLTER and iLTER	Data pool
Definition	 Sites aimed to focus research activities on limited number of regions of highest priority for the community Collecting rich datasets by prioritizing limited resources of data providers Spatial focal points for measurement and long-term observations 	 An essential component of global efforts to better understand ecosystems They improve knowledge on ecosystem structure and function They improve knowledge on long-term ecosystem response to environmental, societal and economic drivers 	 A mechanism to share data and information based on a contribution from partners Principle: direct collaboration of science and practice Main focus: RS-EBVs
Pros for EO cal/val and applications	 Compilation and consolidation of data and metadata Providing efficient data on accessible platforms to enable ongoing research Mostly providing open access data 	 Sites are chosen to represent major ecosystem types or biomes Emphasizing the study of ecological phenomena over long periods Data collection over multiple core areas Opportunity for LTER-b based research focus Baseline data as a means of comparison with shorter-term results in sub-disciplines and sub-regions 	 Simple local management Comparatively less funding requirements Flexibility for multi-sector and multidisciplinary research Not restricted to certain measurements Enabling provision of a high variety of data Validation of RS-EBVs Potential test field for new EO data cal/val Educational and training assets
Cons for EO cal/val and applications	 Long-term funding for inter-agency platform Communication among stakeholders Ensuring in-situ data availability over the lifetime of EO missions. Consistent guidelines for supersite selection and management Long-term funding should be guaranteed Tendency towards investing resources on sites with currently assured long-term data and funds 	 Occasional budget constraints Choosing the most efficient way to meet LTER data management needs Achieving economy of scale in data management for a spatially dispersed network Should data be archived, or published as products? 	 Mainly based on within-network confidence building Financial instability for repeated and/or demanding field and in-situ measurements No independent budget for administration, field work, research and assistants The use of data is limited to data pool members

FIGURE 1 Info-box: main definition, pros and cons of supersites, LTER sites and data pools for earth observation applications. Abbreviations: cal/val, calibration/validation; eLTER, European long-term ecosystem research; iLTER, international long-term ecological research; LTER, long-term ecological research; RS-EBV, remote sensing-enabled essential biodiversity variable

spatial domains with specific ecosystem characteristics. In an ideal set-up, such data pools could be defined in a way to couple a small core of thematic/local stakeholders with a multidisciplinary network from research-and-development institutions, thereby forming an active initiative to foster the entire workflow of conceptualization, research and implementation. This is advantageous as it converts the data pool to a pool of ideas, in which each new idea primarily builds on previous results and analysis. Hence, this further supports the development of methods and leads to growing knowledge on the focal region and its ecological processes. Nevertheless, data pools require a significant initial effort to build confidence, ongoing coordination, as well as dissemination of results and provision of deliverables for subsequent research works. Their existence and characteristics (e.g. in comparison to the supersites) could also be promoted through relevant and operational Copernicus services (https://www.coper nicus.eu/en/copernicus-services).

One may also note that the data pool principle is based on sharing intellectual properties, that is, data, methods and know-how instead of reallocating the data ownership or a sole data transfer. Therefore, data remain under the originator/owner's custody, but both data and science sharing become the norm as trust builds. This follows a different data sharing policy than it is typically implemented in supersites, in which data should be made publicly available since they are obtained using public funding (see Clarke et al., 2011).

2 | THE BENEFIT OF STRICTLY PROTECTED AREAS AS A FOCAL REGION

The current global extent of strictly protected areas (PAs) (International Union for Conservation of Nature (IUCN) categories Ia, Ib and II) follows a distribution listed in (https://www.protectedp lanet.net/region), comprising non-intervention ecosystems that can be subject to joint research, particularly on RS-EBVs (Reddy et al., 2020). In view of the previously hypothesized 'global biodiversity observatory' (Jetz et al., 2016), data pool provides an example of integrating remote sensing spatial data, model-based approaches and in-situ trait and biodiversity measurements. Examples of such variables are species occurrence (from EBV category: species populations), biophysical plant traits (from EBV category: species traits), vegetation height and fragmentation metrics (from EBV category: ecosystem structure) and vegetation phenology (from EBV category: ecosystem function) (see Skidmore et al., 2015). Areas under strictly protected IUCN categories, as well as other globally endorsed PAs like United Nations Educational, Scientific and Cultural Organization (UNESCO) programs World Heritages, Biosphere Reserves and Man and the Biosphere would provide higher logistical and financial feasibility to survey most of these traits. Ecosystem research within the strictly protected zones is merited based on their pristine natural/ near-natural condition, within which processes and interactions can be surveyed (Stolton et al., 2015). Furthermore, intensive research within PAs has been stated to be beneficial with protective effects for ecosystem conservation via benefiting local communities,

increasing the awareness to safeguard biodiversity as well as the possibility for fundraising (Laurance, 2013).

Here, we introduce the remote sensing data pool initiative for the Bohemian Forest (Šumava mountains) ecosystem, which is a seamless case of a direct collaboration of science and practice for RS-EBVs on a transboundary PAs level, comprising entities from universities, space agency and PAs management. It is a landscape-level, participatory and reasonable alternative of typical supersites to develop validated practical products, EBVs and management plans based on remote sensing and forest ecosystem science.

3 | CASE: THE BOHEMIAN FOREST ECOSYSTEM DATA POOL

3.1 | Geographical domain

The focal region of this data pool comprises a transboundary region of the approximately 24,240 ha Bavarian Forest National Park in Germany and 68,460 ha Šumava National Park in the Czech Republic. It consists of contiguous land use types within the Central European temperate and high altitude zones, including diverse natural and near-natural habitats ranging from temperate coniferous, deciduous and mixed stands to deadwood and recovered areas formerly affected by European bark beetle (*Ips typographus* L.), peat bogs, small clear-cut patches and other disturbances to habitat types (Figure 2).

The area is also identified as the Inner Bavarian Forest and comprises one of the largest contiguous forest ecosystems in Central Europe. In this case, the German-Czech border corresponds the Bohemian Forest ridgeline, which is also the watershed between the Danube and Elbe rivers and is considered as a part of European Green Belt (www.europeangreenbelt.org). The interactions between various site factors such as climate and soil are clearly reflected in this focal region, especially in the altitude-dependent zonation of the forests (Cailleret et al., 2014).

3.2 | Construction of the data pool

The idea to establish a data pool initiative to enable research and development based on RS-EBV-based data collection dates back to the concept suggested by Heurich (2006) for 'establishment of a test area of remote sensing sensors', a data pool in which multi-scale aerial photography, phenocam data, seasonal LiDAR and interferometric RADAR could be integrated with extensive field inventory and corresponding precise geodetic infrastructure (Heurich, 2006). This was later followed by personal communications within the core network of Bavarian Forest National Park (BFNP, https://www.nationalpark-bayerischer-wald.bayern. de), University of Würzburg (UW, https://www.uni-wuerzburg. de), the Faculty Geo-Information Science and Earth Observation at the University of Twente (ITC, https://www.itc.nl/) and the German Remote Sensing Data Center of the German Aerospace

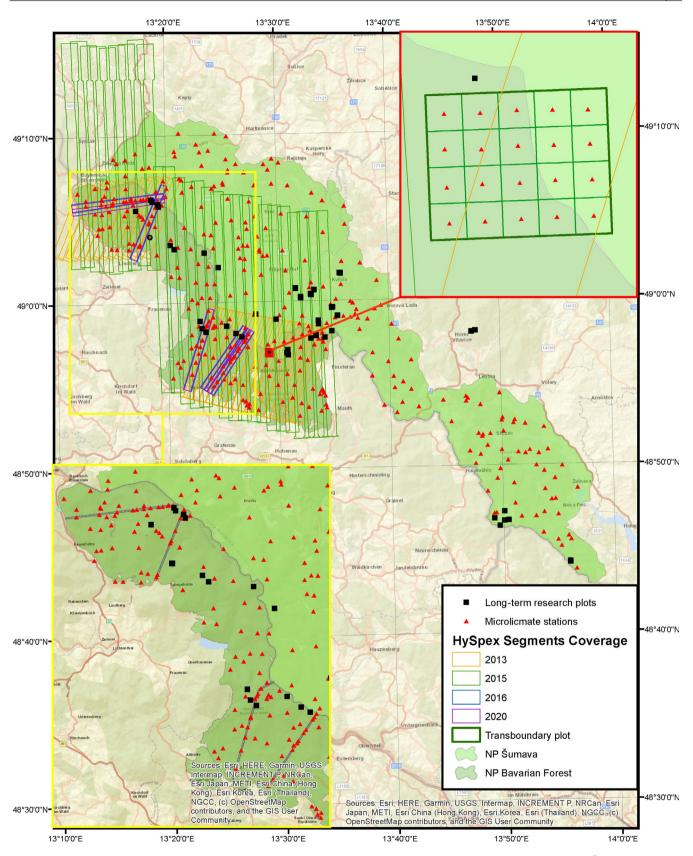


FIGURE 2 Sampling locations of the main data acquisition campaigns within the data pool region (Bavarian Forest and Šumava National Parks). HySpex data coverage has been shown as one of the examples of earth observation data within the data pool (please refer Appendix 3a for the full list)

Center (DFD-DLR, https://www.dlr.de/eoc), and led to an initial cooperation agreement. The data pool was officially established in 2015 by a final cooperation agreement among those as well as Šumava National Park (SNP, https://www.npsumava.cz), Munich University of Applied Sciences (MUAS, https://www.hm.edu), Technical University of Munich (TUM, https://www.tum.de/), The Czech Global Change Research Institute (CzechGlobe, https:// www.czechglobe.cz), University of South Bohemia (USB, https:// www.jcu.cz) and the Czech Academy of Sciences (IBOT, https:// www.ibot.cas.cz) (Figure 3). The latest agreement released in April 2021 extended the network to three further institutions including Helmholtz-Zentrum für Umweltforschung (UFZ, Germany, https://www.ufz.de), Ludwigs-Maximilians-University Munich (LMU, Germany, https://www.lmu.de) and K.N. Toosi University of Technology (KNTU, Iran, https://en.kntu.ac.ir) (see the News Feed in German: https://www.nationalpark-bayerischer-wald.bayern. de/forschung/projekte/fernerkundungsdatenpool.htm).

The main activities of the data pool were the establishment of a RS-EBV laboratory by (a) acquisition and archiving of large field and remote sensing datasets, (b) considering the entire ecosystem as a test environment for the sensors on-board the upcoming DLR/ESA missions, (c) leveraging these multi-source data to study the dynamics of natural and near-natural ecosystems, (d) facilitating a closed collaborative environment for joint research on RS-EBVs and (e) providing the required facts and hints for the management of both PAs and beyond (Holzwarth et al., 2019).

Main effort was put on sampling designs and measurements of biophysical and biochemical vegetation traits. Key examples are leaf area index (LAI; e.g. Xie et al., 2021), Chlorophyll (e.g. Ali et al., 2020; Darvishzadeh et al., 2019), specific leaf area (SLA; e.g. Ali et al., 2016), nitrogen (e.g. Wang et al., 2017), leaf dry matter content (LDMC; e.g. Ali et al., 2016), carbon (e.g. Gara et al., 2019), species occurrence (e.g. Krzystek et al., 2020) and 3D vegetation structural attributes (e.g. Liu et al., 2018). We briefly assessed the international influence and visibility of the data pool by an analysis of the resulted ISI journal publications. The word cloud created from titles of the total 69 journal contributions (Figure 4) suggests repeated occurrence of keywords such as forest, temperate, LiDAR, mapping, tree, leaf, habitat and data. The journal publications can be thematically clustered in topics summarized in Figure 4. In addition, Figure 5 shows the geographical distribution of 547 research works citing papers from the data pool, based on which the majority of citations have been from China, Germany and the United States.

The reader is referred to the Appendix 2a for a qualitative summary of journal publications. The Appendix 2b shows a chronological summary of publication Impact Factors per topic, which suggests an increase in the quantity and quality of research on topics 1, 4 and 5, as well as general dearth in extensive research on topics 8–10. The Appendix 2c summarizes the sum of total citations during January 2014–June 2021.

3.3 | Outputs for data sharing, training and management

3.3.1 | Remote sensing data

The data pool serves primarily for remote sensing data provision and gives access to data from several, partly exclusive, data collection campaigns for members. A full list is presented in Appendices 3a,b that provides summaries on commonly and exclusively available data sources. Examples include airborne LiDAR data acquired by Riegl LMS-Q 680i waveform system for the entire BFNP (in 2012 and 2017), Šumava NP (in 2017) as well as across the so-called BIOKLIM transects within BFNP (in 2016) that were formerly established for measuring biodiversity traits (Bässler et al., 2009). In addition, colour-infrared and RGB (CIR-RGB) aerial photography campaigns

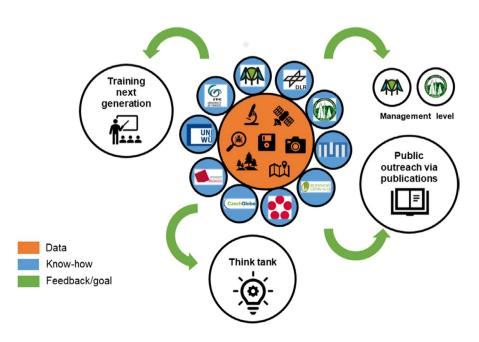


FIGURE 3 Schematic design of structure and relationships within the data pool

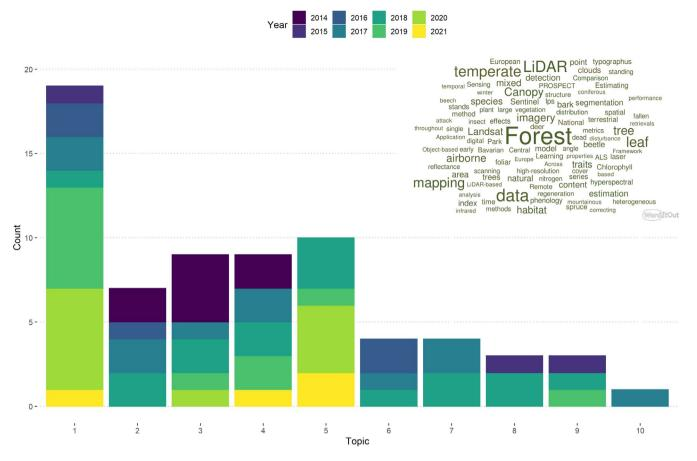


FIGURE 4 Quantitative summary of ISI journal publications by topic. The topic numbers include (1) leaf traits, (2) tree delineation and segmentation, (3) ecology of mammals, (4) forest disturbance, (5) species composition, (6) understorey, (7) phenology, (8) avian species ecology, (9) forest inventory and (10) DTMs/DSMs analysis. The word cloud on the top right side shows the summary of titles from 69 ISI journal papers published within the data pool (January 2014–June 2021), where the letter size corresponds to its rate of occurrence. It was created by www.worditout.com

135 PEOPLES R CHINA	47 Australia	37 Spain	29 FINLAND	24 austria	24 switzerland	
	40	35				
103 germany	NETHERLANDS	CANADA	18 poland	11 JAPAN	10 INDIA	9 Norwa
	38 CZECH REPUBLIC	31 FRANCE	17			
95 USA			BELGIUM	9 SOUTH AFRICA	8 IRELAN	8 Roman
UJA	38 ITALY	30 ENGLAND	16 SLOVAKIA	9 South Korea		
					8 swede	8 SWEDEN

FIGURE 5 Geographical distribution of 547 citations (excluding self-citations) for the retrieved 59 publications from systematic search on the Web of Knowledge[®] (January 2014–June 2021)

were conducted during 1988–2020 yearly across the entire BFNP, and during 2006–2020 across Šumava NP. Furthermore, crossborder data by ultra-light UAV are acquired in 2018.

Information on leaf/canopy traits for remote sensing-assisted leaf-to-canopy upscaling involves access to airborne imaging spectroscopy data, for which campaigns from DLR's HySpex sensor systems along the visible, near-infrared and shortwave infrared domains were conducted across biodiversity transects (2016, 2017 and 2020), larger within-BFNP areas (2013) and the entire area (2015). The data acquired in 2017 were collected by NERC Airborne Research Facility (NERC ARF; http://arsf.nerc.ac.uk) with Specim AISA Fenix and Owl (thermal domain) systems during a European Facility for Airborne Research (EUFAR, https://www.eufar.net)sponsored PhD summer school 'RS4ForestEBV-airborne remote sensing for monitoring essential biodiversity variables in forest ecosystems' (Darvishzadeh et al., 2017). Further airborne imaging spectroscopy data acquisition is foreseen in 2021 with NASA's Airborne visible/infrared imaging spectrometer-next generation (AVIRIS-NG) instrument.

Additional data were recently acquired by the DLR Earth Sensing Imaging Spectrometer. DESIS (on-board the International Space Station from June 2018 on) in 2019 and 2020, and the site was additionally targeted by ESA's PRecursore IperSpettrale della Missione Applicativa (PRISMA) mission from summer 2020. The current database also includes multitemporal SPOT-5 satellite data (from 2015) as well as Advanced Land Observing Satellite (ALOS) (20 data acquisitions during 2006–2017), TerraSAR-X (more than 100 data acquisitions during 2007–2016) Synthetic Aperture Radar data.

3.3.2 | In-situ data

Furthermore, the field data include plot-based structural, compositional and functional forest attributes for RS-EBV studies, including leaf- and canopy-level traits. The highest effort has been on sampling the leaf- and canopy-level traits of SLA, chlorophyll, leaf-level stream density and nitrogen content, carbon content, LDMC, stomata conductance, equivalent water thickness as well as tree height, diameter, LAI and canopy closure. In addition, more spectrally relevant data comprise aerial photo-based land cover and habitat type maps, hemispherical photographs, terrestrial laser scanner point clouds and PhenoCam data installed on fixed locations (see the full list in Appendix 3).

3.3.3 | Implications for training and management

The data pool was primarily designed for developing and validating useful products for managers from available and upcoming remote sensing sensors. A bonus has been that the field data campaigns stimulated interdisciplinary research and research directions in particular in the domain of RS-EBVs within two long-established ecologically contiguous, strictly protected national parks.

The research output directly impacted the monitoring and management of the PAs, justifying the investments of the NP administrations. For example, development of methods for single tree detection from airborne LiDAR data in combination with digital aerial photography enabled the administrations to carry out a more precise forest monitoring, while reducing costs up to 10% compared with traditional forest inventories (Latifi et al., 2015). Additionally, LiDAR-derived information has formed an essential contribution in many ecological research projects, supporting information on forest structure and helping to answer questions that could not be answered with conventional forest inventory data. Nature conservation management also benefited from the work by producing finescale habitat models, which have helped identifying critical habitats of rare species. These supported targeted management measures to promote their survival (Kortmann, Hurst, et al., 2018; Kortmann, Mueller, et al., 2018; Zielewska-Büttner et al., 2018), Applying products from the data pool enabled addressing fundamental ecological questions such as the meaning of habitat amount versus fragmentation for conserving rare dead wood-dependent species or the development of multi-taxa diversity along a forest succession gradient (Hilmers et al., 2018; Seibold et al., 2017).

These developments were also transferred to areas outside of the two national parks such as the German exploratories for large-scale and long-term functional biodiversity research (http:// www.biodiversity-exploratories.de/) and resulted in high-ranking research output in both communities of remote sensing (Bae et al., 2019) and ecology (Bae et al., 2021; Heidrich et al., 2020). The data pool also serves as an important platform for the research on natural disturbance, which contributes to developing methods for the remote sensing-based detection of insect outbreaks (Latifi et al., 2018; Oeser et al., 2021; Tanase et al., 2018). These products are additionally used for the NP management and the analysis of the spatio-temporal dynamics of bark beetle populations (Seidl et al., 2016) and forest development (Senf et al., 2019), with impacts on management stretching beyond the data pool (Senf & Seidl, 2021; Stereńczak et al., 2020). Ecological and remote sensing concepts have been developed among groups within the data pool which have been translated into papers and policy documents beyond the data pool itself. Examples are (a) biodiversity policy Used in Convention on Biodiversity Subsidiary Body on Scientific, Technical and Technological Advice (SBSSTA, https://www.cbd.int/sbstt a13/about.shtml) Policy Development 2017, (b) Biodiversity Policy Development 2018 developed letter from convention of biological diversity (CBD, https://www.cbd.int) secretariat to committee on earth observation satellites (CEOS, https://ceos.org) to maximize utilization of space-borne assets by the parties to the conventions, (c) ESA-based Copernicus Hyperspectral Imaging Mission for the Environment (CHIME, https://directory.eoportal.org/web/eopor tal/satellite-missions/c-missions/chime-copernicus) satellite Mission Advisory Group (2017-present) and (d) presentation and provision of evidence to Netherlands House of Representatives (https://www. houseofrepresentatives.nl) hearing and debate on monitoring illegal poaching.

The data pool additionally serves as a platform to stimulate new research questions going beyond those that were considered at the time of its establishment, and to provide management with sought after indicators, information and advice. It has succeeded in supporting multiple joint field campaigns for management purposes or targeted for specific new research objectives. A recent review (Holzwarth et al., 2020) demonstrated that most studies on remote sensing of forest ecosystems in Germany are taking place in the BFNP. In addition, an annual workshop of the data pool (since 2015) for presentation and discussion of the accomplishments and ongoing research provides a discussion forum among junior and senior scientists of member institutions, in which new field and remote sensing data campaigns are discussed and decided in terms of their extent, location, sample size and required logistics.

4 | CONCLUSIONS AND OUTLOOKS

The open data/open science policy is underlined by the EU initiative of the European Open Science Cloud (https://eosc-portal.eu) which is implementing the FAIR (Findable, Accessible, Interoperable, Reusable) principles. So far, there has been no common platform on which all data are physically stored and made available, thus only the metadata of all available datasets is published on a data pool internal share point. This also ensures that the data owner is always informed about the use of the data. However, this is under consideration to be changed in the future, as a result of increase in participation of new institutions in the data pool.

All in all, this idea is associated with the advantages that (a) research topics are enabled to be broadly defined, (b) an in-depth collaboration with space agency (in this case DLR) is guaranteed, (c) the scientific results can be directly integrated into protected area management, (d) research for covering multiple aspects related to ecosystem monitoring with earth observation is repeated and broadly networked, (e) experimental errors are corrected to a large degree via repeated and internally connected research topics on geographically overlapping areas. Last but not least, the areas covered in the data pool are currently regarded as fixed forest ecosystem test fields for feasibility studies on new satellite missions (e.g. DESIS, CHIME and EnMAP). In the future, it may be possible to contact other field site networks to coordinate and link with local data pool initiatives, but this should be well-thought to maintain respecting the unique data-sharing arrangements of the data pool.

Finally, we suggest a range of future actions for reinforcing this (and other structurally similar data pools) including increased use for calibration of satellite data from upcoming DLR and public-private partnership campaigns, and use of cloud-based data infrastructures that increase training opportunities. The data pool is currently seeking a cloud-based solution similar to DIAS (Data and Information Access Services; e.g. CODE-DE developed by DLR, https://code-de. org) to store/access and process the data.

We also propose a collaboration between similar sites to standardize data capturing to increase the possibilities for training and testing applications to map biodiversity from space. We are planning to develop the data pool as a part/cornerstone of the suggested 'global biodiversity observatory' (Jetz et al., 2016) with an in-deep integration of in-situ trait and biodiversity measurements with remote sensing data. Therefore, an integration into national and international initiatives such as GEO BON will be pursued.

Finally, publishing a 'best practice tutorial for RS-EBV data pool establishment', has direct implications for establishing and maintaining similar constructions in other geographical parts of the globe.

ACKNOWLEDGEMENTS

Josef Brůna was supported by the long-term research development project no. RVO 67985939 from the Czech Academy of Sciences. UT staff were supported by the Horizon 2020 research and innovation programme—European Commission 'BIOSPACE Monitoring Biodiversity from Space' project (Grant agreement ID 834709, H2020-EU.1.1).

CONFLICT OF INTEREST

The authors have no conflict of interest.

AUTHORS' CONTRIBUTIONS

H.L., S.H., A.S. and M.H. designed the research and wrote the first draft of paper; J.C., M.H., J.B. and S.H. provided the raw material on the data pool statistics; H.L., S.H. and J.B. conducted the systematic literature search, data processing and preparation of quantitative results. H.L., S.H, A.S., M.H., R.D., J.M., L.H. and U.H commented on the draft and all authors finalized it. H.L. was the corresponding author.

PEER REVIEW

The peer review history for this article is available at https://publo ns.com/publon/10.1111/2041-210X.13695.

DATA AVAILABILITY STATEMENT

The required data and R code to produce boxplots of data pool publications (2014–2021) are available at Github and can be retrieved via https://zenodo.org/badge/latestdoi/390224424 under https://doi.org/10.5281/zenodo.5146374.

ORCID

Hooman Latifi https://orcid.org/0000-0003-1054-889X Andrew Skidmore https://orcid.org/0000-0002-7446-8429 Josef Brůna https://orcid.org/0000-0002-4839-4593 Roshanak Darvishzadeh https://orcid. org/0000-0001-7512-0574

Martin Hais b https://orcid.org/0000-0001-9541-5847 Uta Heiden https://orcid.org/0000-0002-3865-1912 Lucie Homolová https://orcid.org/0000-0001-7455-2834 Peter Krzystek https://orcid.org/0000-0002-1066-1377 Tiejun Wang https://orcid.org/0000-0002-1138-8464 Jörg Müller https://orcid.org/0000-0002-1409-1586 Marco Heurich https://orcid.org/0000-0003-0051-2930

REFERENCES

- Ali, A. M., Darvishzadeh, R., Skidmore, A., Gara, T. W., O'Connor, B., Roeoesli, C., Heurich, M., & Paganini, M. (2020). Comparing methods for mapping canopy chlorophyll content in a mixed mountain forest using Sentinel-2 data. *International Journal of Applied Earth Observation and Geoinformation*, 87, 102037. https://doi. org/10.1016/j.jag.2019.102037
- Ali, A. M., Darvishzadeh, R., Skidmore, A. K., van Duren, I., Heiden, U., & Heurich, M. (2016). Estimating leaf functional traits by inversion of PROSPECT: Assessing leaf dry matter content and specific leaf area in mixed mountainous forest. *International Journal of Applied Earth Observation and Geoinformation*, 45, 66–76. https://doi. org/10.1016/j.jag.2015.11.004
- Bae, S., Heidrich, L., Levick, S. R., Gossner, M. M., Seibold, S., Weisser, W.
 W., Magdon, P., Serebryanyk, A., Bässler, C., Schäfer, D., Schulze, E.D., Doerfler, I., Müller, J., Jung, K., Heurich, M., Fischer, M., Roth, N.,
 Schall, P., Boch, S., ... Müller, J. (2021). Dispersal ability, trophic position and body size mediate species turnover processes: Insights from
 a multi-taxa and multi-scale approach. *Diversity and Distributions*, 27(3), 439–453. https://doi.org/10.1111/ddi.13204
- Bae, S., Levick, S. R., Heidrich, L., Magdon, P., Leutner, B. F., Wöllauer, S., Serebryanyk, A., Nauss, T., Krzystek, P., Gossner, M. M., Schall, P., Heibl, C., Bässler, C., Doerfler, I., Schulze, E.-D., Krah, F.-S., Culmsee, H., Jung, K., Heurich, M., ... Müller, J. (2019). Radar vision in the mapping of forest biodiversity from space. *Nature Communications*, 10, 4757. https://doi.org/10.1038/s41467-019-12737-x
- Bässler, C., Förster, B., Moning, C., & Müller, J. (2009). The BIOKLIM project: Biodiversity research between climate change and wilding in a temperate montane forest – The conceptual framework. Waldökologie, Landschaftsforschung und Naturschutz, 7, 21–24.
- Cailleret, M., Heurich, M., & Bugmann, H. (2014). Reduction in browsing intensity may not compensate climate change effects on tree species composition in the Bavarian Forest National Park. *Forest Ecology and Management*, 328, 179–192.
- Clarke, N., Fischer, R., De Vries, W., Lundin, L., Papale, D., Vesala, T., Merilä, P., Matteucci, G., Mirtl, M., Simpson, D., & Paoletti, E. (2011). Availability, accessibility, quality and comparability of monitoring data for European forests for use in air pollution and climate change science. *iForest - Biogeosciences and Forestry*, 4(4), 162–166. https:// doi.org/10.3832/ifor0582-004
- Darvishzadeh, R., Skidmore, A. K., Abdullah, H., Cherenet, E., Ali, A. M., Wang, T., Nieuwenhuis, W., Heurich, M., Vrieling, A., O'Connor, B., & Marc, P. (2019). Mapping leaf chlorophyll content from Sentinel-2 and RapidEye data in spruce stands using the invertible forest reflectance model. International Journal of Applied Earth Observation and Geoinformation, 79, 58–70. https://doi.org/10.1016/j. jag.2019.03.003
- Darvishzadeh, T., Skidmore, A. K., Holzwarth, S., Domingo, D., Torresani, M., Neinavaz, E., Gara, T. W., & Abdullah, H. (2017). RS4ForestEBV Scientific Report. 9th EUFAR Training Course RS4forestEBV, 3–14 July 2017. https://doi.org/10.13140/RG.2.2.12524.26248
- Dyer, R. J., Gillings, S., Pywell, R. F., Fox, R., Roy, D. B., & Oliver, T. H. (2017). Developing a biodiversity-based indicator for large-scale environmental assessment: A case study of proposed shale gas extraction sites in Britain. *Journal of Applied Ecology*, *54*, 872-882. https://doi.org/10.1111/1365-2664.12784
- Fischer, R., Aas, W., De Vries, W., Clarke, N., Cudlin, P., Leaver, D., Lundin, L., Matteucci, G., Matyssek, R., Mikkelsen, T. N., Mirtl, M., Öztürk, Y., Papale, D., Potocic, N., Simpson, D., & Tuovinen, L.-P. (2011). Towards a transnational system of supersites for forest monitoring and research in Europe - An overview on present state and future recommendations. *iForest*, 2011(4), 167–171. https://doi.org/10.3832/ifor0584-004
- Gara, T. W., Darvishzadeh, R., Skidmore, A. K., Wang, T., & Heurich, M. (2019). Accurate modelling of canopy traits from seasonal Sentinel-2 imagery based on the vertical distribution of leaf traits. *ISPRS Journal*

of Photogrammetry and Remote Sensing, 157, 108–123. https://doi. org/10.1016/j.isprsjprs.2019.09.005

- Heidrich, L., Bae, S., Levick, S., Seibold, S., Weisser, W., Krzystek, P., Magdon, P., Nauss, T., Schall, P., Serebryanyk, A., Wöllauer, S., Ammer, C., Bässler, C., Doerfler, I., Fischer, M., Gossner, M. M., Heurich, M., Hothorn, T., Jung, K., ... Müller, J. (2020). Heterogeneitydiversity relationships differ between and within trophic levels in temperate forests. *Nature Ecology & Evolution*, *4*, 204–1212. https:// doi.org/10.1038/s41559-020-01292-0
- Heurich. (2006). Evaluierung und Entwicklung von Methoden zur automatisierten Erfassung von Waldstrukturen aus Daten flugzeuggetragener Fernerkundungssensoren. Project report. Forstliche Forschungsberichte München, ISBN 3-933506-33-6.
- Hilmers, T., Friess, N., Bässler, C., Heurich, M., Brandl, R., Pretzsch, H., Seidl, R., & Müller, J. (2018). Biodiversity along temperate forest succession. *Journal of Applied Ecology*, 55(6), 2756–2766. https://doi. org/10.1111/1365-2664.13238
- Holzwarth, S., Heiden, U., Heurich, M., Müller, J., Stáry, M., & Skidore, A. (2019). Data pool initiative for the Bohemian Forest Ecosystem; 4 years of success. Proceedings of ESA Living Planet Symposium, 13–17 May 2019, Milan-Italy.
- Holzwarth, S., Thonfeld, F., Abdullahi, S., Asam, S., Canova, E., Gessner, U., Huth, J., Kraus, T., Leutner, B., & Kuenzer, C. (2020). Earth observation based monitoring of forests in Germany: A review. *Remote Sensing*, 12, 3570. https://doi.org/10.3390/rs12213570
- Jetz, W., Cavender-Bares, J., Pavlick, R., Schimel, D., Davis, F. W., Asner, G. P., Guralnick, R., Kattge, J., Latimer, A. M., Moorcroft, P., Schaepman, M. E., Schildhauer, M. P., Schneider, F. D., Schrodt, F., Stahl, U., & Ustin, S. L. (2016). Monitoring plant functional diversity from space. *Nature Plants*, *2*, 16024. https://doi.org/10.1038/nplan ts.2016.24
- Jetz, W., McGeoch, M. A., Guralnick, R., Ferrier, S., Beck, J., Costello, M. J., Fernandez, M., Geller, G. N., Keil, P., Merow, C., Meyer, C., Muller-Karger, F. E., Pereira, H. M., Regan, E. C., Schmeller, D. S., & Turak, E. (2019). Essential biodiversity variables for mapping and monitoring species populations. *Nature Ecology and Evolution*, *3*, 539–551. https://doi.org/10.1038/s41559-019-0826-1
- Karan, M., Liddell, M., Prober, S. M., Arndt, S., Beringer, J., Boer, M., Cleverly, J., Eamus, D., Grace, P., Van Gorsel, E., Hero, J.-M., Hutley, L., Macfarlane, C., Metcalfe, D., Meyer, W., Pendall, E., Sebastian, A., & Wardlaw, T. (2016). The Australian SuperSite Network: A continental, long-term terrestrial ecosystem observatory. *Science of the Total Environment*, 568, 1263–1274. https://doi.org/10.1016/j.scito tenv.2016.05.170
- Kortmann, M., Hurst, J., Brinkmann, B., Heurich, M., Silveyra González, R., Müller, J., & Thorn, S. (2018). Beauty and the beast. How a bat utilizes forests shaped by outbreaks of an insect pest. *Animal Conservation*, 21(1), 21–30. https://doi.org/10.1111/acv.12359
- Kortmann, M., Mueller, J., Latifi, H., Seidl, R., Heurich, M., Rösner, R., & Thorn, S. (2018). Forest structure following natural disturbances and early succession provides habitat for two avian flagship species, capercaillie (*Tetrao urogallus*) and hazel grouse (*Tetrastes bonasia*). Biological Conservation, 226, 81–91. https://doi.org/10.1016/j. biocon.2018.07.014
- Krzystek, P., Serebryanyk, A., Schnörr, C., Červenka, J., & Heurich, M. (2020). Large-scale mapping of tree species and dead trees in Šumava National Park and Bavarian Forest National Park using lidar and multispectral imagery. *Remote Sensing*, 12(4), 661.
- Latifi, H., Dahms, T., Beudert, B., Heurich, M., Kübert, C., & Dech, S. (2018). Synthetic RapidEye data used for the detection of areabased spruce tree mortality induced by bark beetles. *Giscience & Remote Sensing*, 55(6), 839–859. https://doi.org/10.1080/15481 603.2018.1458463
- Latifi, H., Fassnacht, F. E., Müller, J., Tharani, A., Dech, S., & Heurich, M. (2015). Forest inventories by LiDAR data: A comparison of single

tree segmentation and metric-based methods for inventories of a heterogeneous temperate forest. *International Journal of Applied Earth Observation and Geoinformation*, 42, 162–174. https://doi. org/10.1016/j.jag.2015.06.008

- Laurance, W. F. (2013). Does research help to safeguard protected areas? *Trends in Ecology & Evolution*, 28(5), 261–266. https://doi. org/10.1016/j.tree.2013.01.017
- Liu, J., Skidmore, A. K., Jones, J., Wang, T., Heurich, M., Zhu, X., & Shi, Y. (2018). Large off-nadir scan angle of airborne LiDAR can severely affect the estimates of forest structure metrics. *ISPRS Journal* of Photogrammetry and Remote Sensing, 136, 13–25. https://doi. org/10.1016/j.isprsjprs.2017.12.004
- Mikkelsen, T. N., Clarke, N., Danielewska, A., Fischer, R. (2013). Towards supersites in forest Ecosystem monitoring and research. Developments in Environmental Science, 13, 475-496. https://doi. org/10.1016/B978-0-08-098349-3.00022-0
- Morsdorf, F., Schneider, F. D., Gullien, C., Kükenbrink, D., Leiterer, R., & Schaepman, M. E. (2020). The Laegeren site: An augmented forest laboratory. In J. Cavender-Bares, J. Gamon, & P. Townsend (Eds.), *Remote sensing of plant biodiversity*. Springer. https://doi. org/10.1007/978-3-030-33157-3_4
- Oeser, J., Heurich, M., Senf, C., Pflugmacher, D., & Kuemmerle, T. (2021). Satellite-based habitat monitoring reveals long-term dynamics of deer habitat in response to forest disturbances. *Ecological Applications*, 31, e2269. https://doi.org/10.1002/eap.2269
- Pereira, H. M., Ferrier, S., Walters, M., Geller, G. N., Jongman, R. H. G., Scholes, R. J., Bruford, M. W., Brummitt, N., Butchart, S. H. M., Cardoso, A. C., Coops, N. C., Dulloo, E., Faith, D. P., Freyhof, J., Gregory, R. D., Heip, C., Höft, R., Hurtt, G., Jetz, W., ... Wegmann, M. (2013). Essential biodiversity variables. *Science*, 339, 277–278. https://doi.org/10.1126/science.1229931
- R code and tables for Appendices 2a and 2b. Retrieved from https:// zenodo.org/badge/latestdoi/390224424. https://doi.org/10.5281/ zenodo.5146374
- Reddy, C. S., Kurian, A., Srivastava, G., Singhal, J., Vorghese, A. O., Padalia, H., Ayyappan, N., Rajeshkar, G., Jha, C. S., & Rao, P. V. N. (2020). Remote sensing enabled essential biodiversity variables for biodiversity assessment and monitoring: Technological advancement and potentials. *Biodiversity and Conservation*, 30, 1–14. https://doi. org/10.1007/s10531-020-02073-8
- Seibold, S., Bässler, C., Brandl, R., Fahrig, L., Förster, B., Heurich, M., Hothorn, T., Scheipl, S., Thorn, T., & Müller, J. (2017). An experimental test of the habitat-amount hypothesis for saproxylic beetles in a forested region. *Ecology*, 98(6), 1613–1622. https://doi.org/10.1002/ ecy.1819
- Seidl, R., Müller, J., Hothorn, T., Bässler, C., Heurich, M., & Kautz, M. (2016). Small beetle, large-scale drivers: How regional and landscape factors affect outbreaks of the European spruce bark beetle. *Journal of Applied Ecology*, 53, 530–540. https://doi. org/10.1111/1365-2664.12540
- Senf, C., Müller, J., & Seidl, R. (2019). Post-disturbance recovery of forest cover and tree height differ with management in Central Europe. *Landscape Ecology*, 34(12), 2837–2850. https://doi.org/10.1007/ s10980-019-00921-9
- Senf, C., & Seidl, R. (2021). Mapping the forest disturbance regimes of Europe. Nature Sustainability, 4(1), 63–70. https://doi.org/10.1038/ s41893-020-00609-y
- Skidmore, A. K., Pettorelli, N., Coops, N. C., Geller, M., Hansen, M., Lucas, R., Mücher, C. A., O'Connor, B., Paganini, M., Pereira, H. M., Schaepman, M. E., Turner, W., Wang, T. & Wegmann, M. (2015). Agree on biodiversity metrics to track from space. *Nature*, *523*, 403– 405. https://doi.org/10.1038/523403a
- Stereńczak, K., Mielcarek, M., Kamińska, A., Kraszewski, B., Piasecka, Z., Miścicki, S., & Heurich, M. (2020). Influence of selected habitat

and stand factors on bark beetle *Ips typographus* (L.) outbreak in the Białowieża *Forest. Ecology and Management*, 459, 117826. https://doi. org/10.1016/j.foreco.2019.117826

- Stolton, S., Dudley, N., Avcıoğlu Çokçalışkan, B., Hunter, D., Ivanić, K.-Z., Kanga, E., Kettunen, M., Kumagai, Y., Maxted, N., Senior, J., Wong, M., Keenleyside, K., Mulrooney, D., & Waithaka, J. (2015). Values and benefits of protected areas. In G. L. Worboys, M. Lockwood, A. Kothari, S. Feary, & I. Pulsford (Eds.), *Protected area governance and management* (pp. 145–168). ANU Press.
- Tanase, M. A., Aponte, C., Mermoz, S., Bouvet, A., Le Toan, T., & Heurich, M. (2018). Detection of windthrows and insect outbreaks by L-band SAR: A case study in the Bavarian Forest National Park. *Remote Sensing of Environment*, 209, 700–711. https://doi.org/10.1016/j. rse.2018.03.009
- Ustin, S. L., & Middleton, E. M. (2021). Current and near-term advances in Earth observation for ecological applications. *Ecological Processes*, 10, 57. https://doi.org/10.1186/s13717-020-00255-4
- Vihervaara, P., Auvinen, A.-P., Mononen, L., Törmä, M., Ahlroth, P., Anttila, S., Böttcher, K., Forsius, M., Heino, J., Heliölä, J., Koskelainen, M., Kuussaari, M., Meissner, K., Ojala, O., Tuominen, S., Viitasalo, M., & Virkkala, R. (2017). How Essential Biodiversity Variables and remote sensing can help national biodiversity monitoring. *Global Ecology and Conservation*, 10, 43–59. https://doi.org/10.1016/j. gecco.2017.01.007
- Wang, Z., Skidmore, A. K., Wang, T., Darvishzadeh, R., Heiden, U., Heurich, M., Latifi, H., & Hearne, J. (2017). Canopy foliar nitrogen retrieved from airborne hyperspectral imagery by correcting for canopy structure effects. *International Journal of Applied Earth Observation and Geoinformation*, 54, 84–94. https://doi. org/10.1016/j.jag.2016.09.008
- White, J. C., Chen, H., Woods, M. E., Low, B., Nasonowa, S. (2019). The Petawawa Research Forest: Establishment of a remote sensing supersite. *The Forestry Chronicle*, 95(3), 149–156. https://doi. org/10.5558/tfc2019-024
- Xie, R., Darvishzadeh, R., Skidmore, A. K., Heurich, M., Holzwarth, S., Gara, T. W., & Reusen, I. (2021). Mapping leaf area index in a mixed temperate forest using Fenix airborne hyperspectral data and Gaussian processes regression. *International Journal of Applied Earth Observation and Geoinformation*, 95, 102242. https://doi. org/10.1016/j.jag.2020.102242
- Zielewska-Büttner, K., Heurich, M., Müller, J., & Braunisch, V. (2018). Remotely sensed single tree characteristics enable the determination of habitat thresholds for the Three-toed woodpecker (*Picoides tridactylus*). *Remote Sensing*, 10(12), 1972. https://doi.org/10.3390/ rs10121972

SUPPORTING INFORMATION

Additional supporting information may be found online in the Supporting Information section.

How to cite this article: Latifi, H., Holzwarth, S., Skidmore, A., Brůna, J., Červenka, J., Darvishzadeh, R., Hais, M., Heiden, U., Homolová, L., Krzystek, P., Schneider, T., Starý, M., Wang, T., Müller, J., & Heurich, M. (2021). A laboratory for conceiving Essential Biodiversity Variables (EBVs)–The 'Data pool initiative for the Bohemian Forest Ecosystem'. *Methods in Ecology and Evolution*, 00, 1–11. <u>https://doi.</u>

org/10.1111/2041-210X.13695